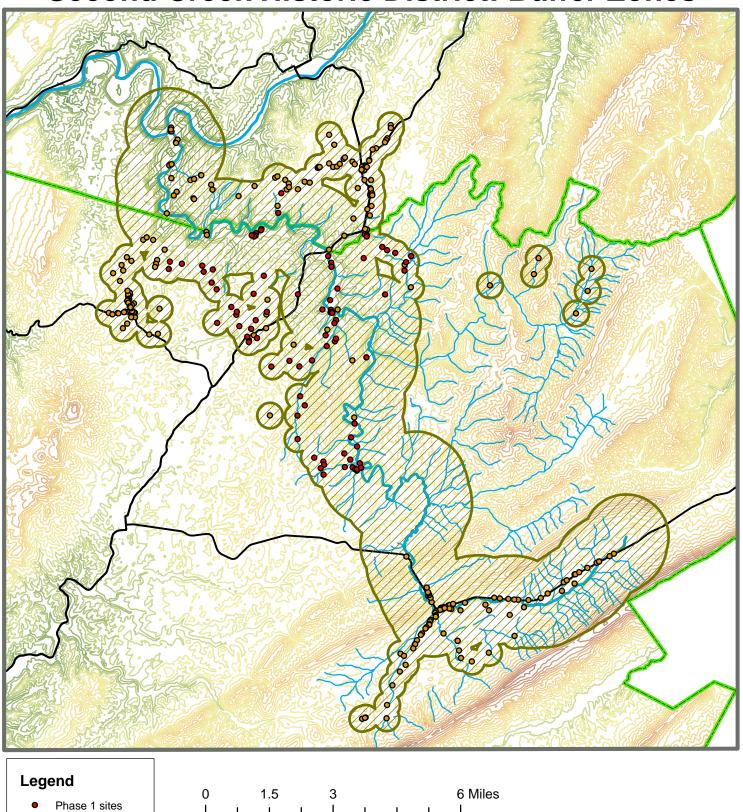
Second Creek Historic District: Buffer Zones



Historic Sites

Roads

2nd Crk

County

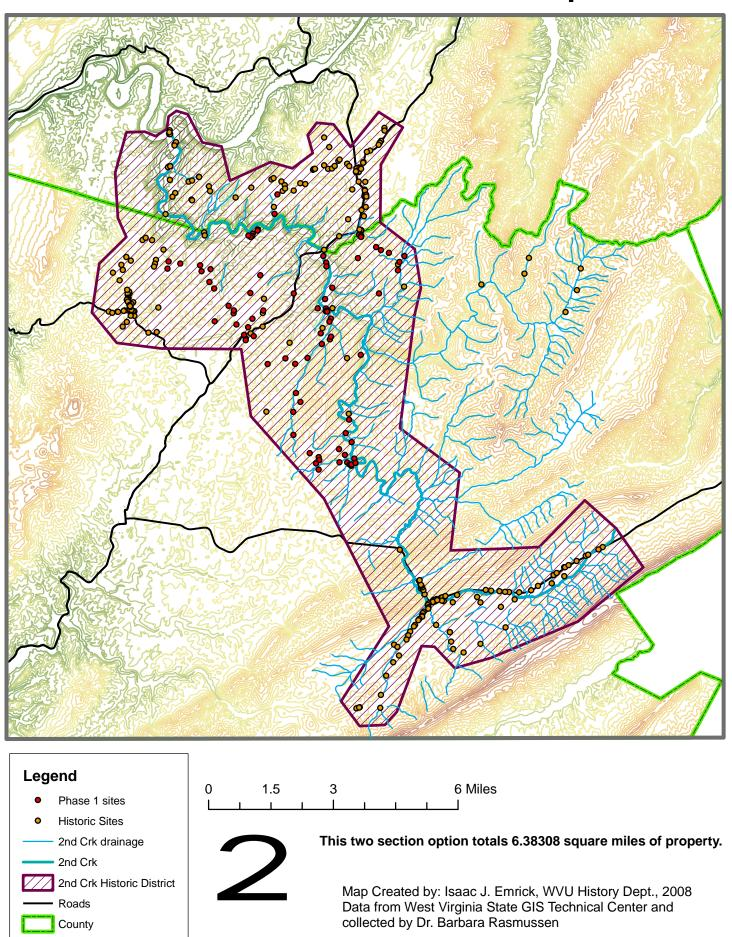
2ndCrkDistBuffer

2nd Crk drainage

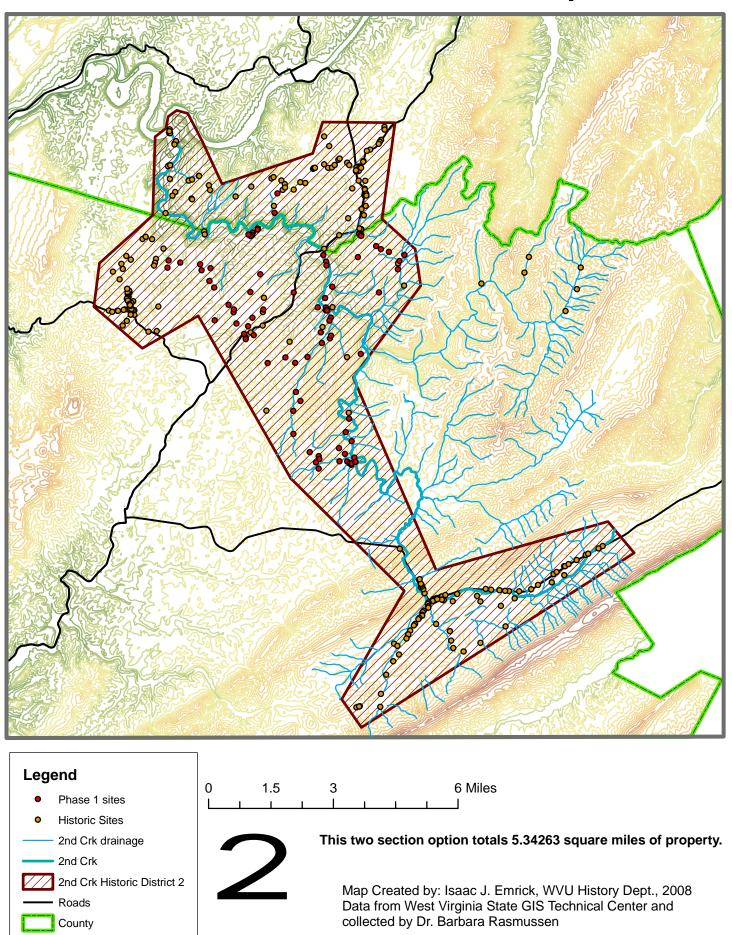


Map Created by: Isaac J. Emrick, WVU History Dept., 2008 Data from West Virginia State GIS Technical Center and collected by Dr. Barbara Rasmussen

Second Creek Historic District: Option 1



Second Creek Historic District: Option 2



Second Creek Historic District: Option 3

